(1) Minor changes to the red line boundary

What is being consulted upon?

The Council is carrying out further localised consultation on amendments to the 'red line boundary' (see explanation below) that was presented at the original Stage 3 consultations.

The changes and the reasons for them are explained on the following drawings.

What is the red line boundary?

When the Council applies for a Development Consent Order, it will seek authorisation for the scheme to be carried out within an area of land shown by a red line on the plans accompanying the application. This is the "red line boundary", and it will include all the land the Council seeks to acquire permanently for the scheme, as well as land over which the Council seeks to acquire rights and land over which the Council seeks temporary possession.

How to respond to the consultation

Any response to this consultation should be made by:

- **Emailing:** gy3rc-st3consultation@norfolk.gov.uk
- Writing to: Freepost Plus RTCL-XSTT-JZSK, Norfolk County Council, GY3RC, Ground floor - south wing, County Hall, Martineau Lane, Norwich NR1 2DH

The deadline for receipt of responses to this consultation is 23:59hrs on 17 March 2019.

This plan shows the scheme proposal and red line boundary presented at consultation in Summer 2018. The further proposed changes to the red line boundary which we are currently consulting upon are also shown.

> Proposed extension to the red line boundary on Suffolk Road northwards so that it includes the Suffolk Road/Boundary Road junction.

Boundary Road

Key

- Red Line Boundary consulted upon in Summer 2018
- Proposed extension of Red Line Boundary

AR DEED

Area of Red Line Boundary extension

Description of Change

Proposed extension to the red line boundary on Suffolk Road northwards so that it includes the

Suffolk Road/Boundary Road junction. Reason for Change

To allow for any potential temporary changes to the junction that may be required during construction of the Scheme in order to maintain access to Suffolk Road.



© Crown copyright and database rights 2017. Ordnance Survey 0100031673



DRAWING TITLE

Great Yarmouth Third River Crossing Further Consultation Design Changes Area 1: Suffolk Road Red Line Boundary Changes

Tom McCabe) (REV.	DESCRIPTION	DRAWN	CHECKED	DATE		INITIAL	DATE	DRAWING No.
Executive Director of Community and Environmental Services							SURVEYED BY			PKA018-MP-098 PROJECT TITLE
Norfolk County Council	ΙΓ						DESIGNED BY	KP	02/19	Great Yarmouth
County Hall Martineau Lane	ΙΓ						DRAWN BY	KP	02/19	Third River Crossing
Norwich NR1 2SG) (CHECKED BY	GB	02/19	NTS PKA018

This plan shows the scheme proposal and red line boundary presented at consultation in Summer 2018. The further proposed changes to the red line boundary which we are currently consulting upon are also shown.



Proposed extension to the red line boundary on Bollard Quay northwards to its northern boundary.



Key

- Red Line Boundary consulted upon in Summer 2018
- Proposed extension of Red Line Boundary
- Area of Red Line Boundary extension

Description of Change

Proposed extension to the red line boundary on Bollard Quay northwards to its northern boundary and southwards to its southern boundary.

Reason for Change

To allow construction vehicles to use the existing access ramps to and from Bollard Quay during construction therefore removing the need to construct a separate temporary access.

Norfolk County Council

Proposed extension to the red line boundary on Bollard Quay southwards to its southern boundary.



DRAWING TITLE

Great Yarmouth Third River Crossing Further Consultation Design Changes Area 2: Bollard Quay Red Line Boundary Changes

Tom McCabe	REV.	DESCRIPTION	DRAWN	CHECKED	DATE	\square	INITIAL	DATE	DRAWING No.	8-MP-099
Executive Director of Community and Environmental Services						SURVEYED BY			PROJECT TIT	
Norfolk County Council						DESIGNED BY	KP	02/19	Great	/armouth
County Hall Martineau Lane						DRAWN BY	KP	02/19		er Crossing FILE No.
Norwich NR1 2SG						CHECKED BY	GB	02/19	NTS	PKA018

Proposed revisions to the red line boundary in the area of the King Centre, which results in areas of land no longer being within the boundary. This plan shows the scheme proposal and red line boundary presented at consultation in Summer 2018. The further proposed changes to the red line boundary which we are currently consulting upon are also shown.

Key

 Red Line Boundary consulted upon in Summer 2018

Harfrey's

Roundabout

Proposed reduction of Red Line BoundaryArea of Red Line Boundary reduction

Description of Change

Proposed revisions to the red line boundary in the area of the King Centre, which results in areas of land no longer being within the Scheme boundary.

Reason for Change

As the Scheme has been developed these areas of land have been identified as being no longer required for the permanent scheme or required temporarily during construction.

© Crown copyright and database rights 2017. Ordnance Survey 0100031673



DRAWING TITLE

Great Yarmouth Third River Crossing Further Consultation Design Changes Area 3: Kings Centre Red Line Boundary Changes

Tom McCabe)	REV.	DESCRIPTION	DRAWN	CHECKED	DATE	(INITIAL	DATE	DRAWING No.
Executive Director of Community and Environmental Services							SURVEYED BY			PKA018-MP-100 PROJECT TITLE
Norfolk County Council							DESIGNED BY	KP	02/19	Great Yarmouth
County Hall Martineau Lane							DRAWN BY	KP	02/19	Third River Crossing SCALE FILE No.
Norwich NR1 2SG)						CHECKED BY	GB	02/19	NTS PKA018

This plan shows the scheme proposal and red line boundary presented at consultation in Summer 2018. The further proposed changes to the red line boundary which we are currently consulting upon are also shown.

Ver

'are

Proposed revisions to the red line boundary in the area of the ASCO, Perenco and Eastern Power Networks sites, which results in areas of land no longer being within the boundary.

Swanstons Road

Sutton Road

Key

Red Line Boundary consulted upon in Summer 2018

Proposed reduction of Red Line Boundary

Area of Red Line Boundary reduction **Description of Change**

Proposed revisions to the red line boundary in the area of the ASCO, Perenco and Eastern Power Networks sites, which

results in areas of land no longer being within the boundary. **Reason for Change**

As the Scheme has been developed these areas of land have been identified as being no longer required for the permanent scheme or required temporarily during construction. © Crown copyright and database rights 2017. Ordnance Survey 0100031673



DRAWING TITLE

Great Yarmouth Third River Crossing Further Consultation Design Changes

Area 4: ASCO/Perenco/Eastern Power Networks Red Line Boundary Changes

(Tom McCabe		REV.	DESCRIPTION	DRAWN	CHECKED	DATE		INITIAL	DATE	DRAWING No.	
	Executive Director of Community and Environmental Services							SURVEYED BY			PKA01 PROJECT TIT	8-MP-101
	Norfolk County Council							DESIGNED BY	KP	02/19		Yarmouth
	County Hall							DRAWN BY	KP	02/19	Third Riv	ver Crossing
	Martineau Lane Norwich NR1 2SG	ļ						CHECKED BY	GB	02/19		FILE No.
		/						UNEURED BY	GD	02/19	NTS	PKA018

This plan shows the scheme proposal and red line boundary presented at consultation in Summer 2018. The further proposed changes to the red line boundary which we are currently consulting upon are also shown.

Proposed reduction to the red line boundary, which results in areas of land no longer being within the boundary.

Key

- Red Line Boundary consulted upon in Summer 2018
- Proposed reduction of Red Line Boundary

Area of Red Line Boundary reduction Description of Change

Proposed revisions to the red line boundary in the area between, 156 and 175 Southtown Road which results in areas of land no longer being within the boundary.

Reason for Change

As the Scheme has been developed these areas of land have been identified as being no longer required for the permanent scheme or required temporarily during construction. © Crown copyright and database rights 2017. Ordnance Survey 0100031673

Norfolk County Council

Great Yarmouth Third River Crossing Further Consultation Design Changes Area 5: 173 Southtown Road Red Line Boundary Changes

Tom McCabe	RE	V.	DESCRIPTION	DRAWN	CHECKED	DATE	(INITIAL	DATE	DRAWING No	
Executive Director of Community and Environmental Services							SURVEYED BY			PKAU PROJECT TIT	18-MP-102
Norfolk County Council							DESIGNED BY	KP	02/19	Great	 Yarmouth
County Hall Martineau Lane							DRAWN BY	KP	02/19	Third Ri SCALE	ver Crossing
Norwich NR1 2SG	\Box						CHECKED BY	GB	02/19	NTS	PKA018

Cromwell Road

Queen Anne's

Roi

This plan shows the scheme proposal and red line boundary presented at consultation in Summer 2018. The further proposed changes to the red line boundary which we are currently consulting upon are also shown.



 Key
 Red Line Boundary consulted upon in Summer 2018
 Proposed reduction of Red Line

Boundary Area of Red Line Boundary reduction

Description of Change

Proposed revisions to the red line boundary in the area of the Atlas Terminal site, which results in areas of land no longer being within the boundary. **Reason for Change**As the Scheme has been developed these areas of land have been identified as being no longer required for the permanent scheme or required temporarily during construction.



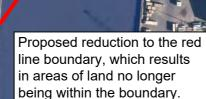




DRAWING TITLE

Great Yarmouth Third River Crossing Further Consultation Design Change Area 7: Atlas Terminal Red Line Boundary Changes

Tom McCabe)	REV.	DESCRIPTION	DRAWN	CHECKED	DATE	(INITIAL	DATE	DRAWING No	
Executive Director of							SURVEYED BY				18-MP-104
Community and Environmental Services										PROJECT TIT	
Norfolk County Council							DESIGNED BY	KP	2/19	-	Yarmouth
County Hall							DRAWN BY	KP	2/19	Third Riv	ver Crossing
Martineau Lane										SCALE	FILE No.
Norwich NR1 2SG)						CHECKED BY	GB	9/19	NTS	PKA018



River

Key

- Red Line Boundary consulted upon in Summer 2018
- Proposed reduction of Red Line Boundary

This plan shows the

proposal and red line boundary presented at consultation in Summer 2018. The further proposed changes to the red line boundary which we are

currently consulting upon

Cromwell

are also shown.

scheme

Area of Red Line Boundary reduction

Description of Change

Proposed revisions to the red line boundary in the area of the Dolphin Public House site, which results in areas of land no longer being within the boundary.

Reason for Change

As the Scheme has been developed these areas of land have been identified as being no longer required for the permanent scheme or required temporarily during construction.

© Crown copyright and database rights 2017. Ordnance Survey 0100031673

Barrack Road

utton Roa



DRAWING TITLE Great Yarmouth Third River Crossing Further Consultation Design Change Area 8: Dolphin Public House Red Line Boundary Changes

Tom McCabe	(REV.	DESCRIPTION	DRAWN	CHECKED	DATE	(INITIAL	DATE	DRAWING No	
Executive Director of Community and Environmental Services	Г						SURVEYED BY			PKA0 ⁷ PROJECT TIT	18-MP-105
Norfolk County Council	F						DESIGNED BY	KP	02/19	Great	Yarmouth
County Hall Martineau Lane	Г						DRAWN BY	KP	02/19		ver Crossing
Norwich NR1 2SG	t						CHECKED BY	GB	02/19	SCALE NTS	FILE No. PKA018

(2) <u>Removal of the large commercial vessel waiting facility to the south of the</u> proposed crossing

What is being consulted upon?

The original Stage 3 consultation documents explained that consideration is being given to a potential large commercial vessel waiting facility, for use in the event that the proposed bridge fails to operate. The documents also explained that the need for this facility would be confirmed in the application for the Development Consent Order (DCO).

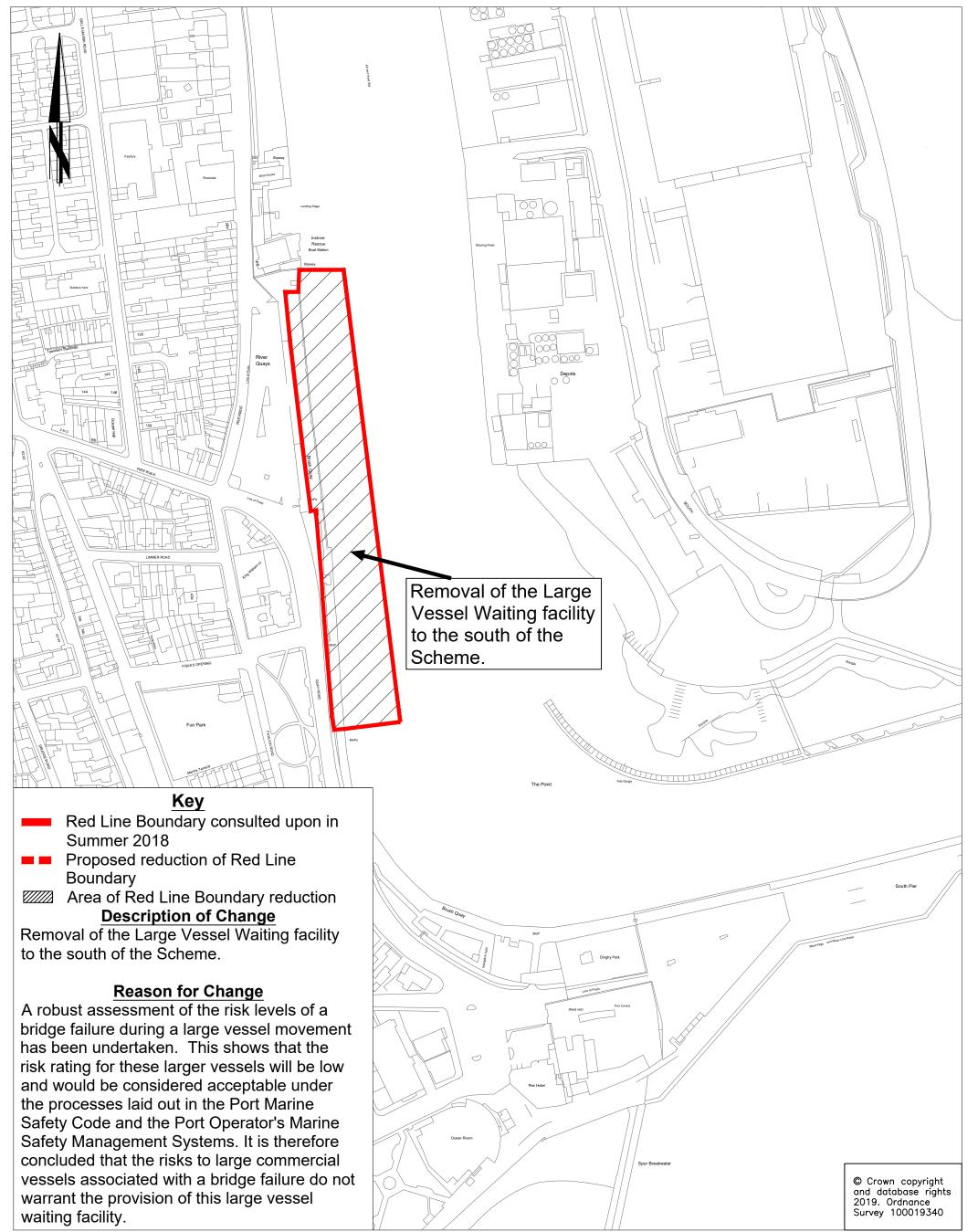
It is now proposed that this waiting facility will not be included in the scheme that will form the application for a DCO. The reason for this proposal is explained on the following drawing.

How to respond to the consultation

Any response to this consultation should be made by:

- **Emailing:** gy3rc-st3consultation@norfolk.gov.uk
- Writing to: Freepost Plus RTCL-XSTT-JZSK, Norfolk County Council, GY3RC, Ground floor - south wing, County Hall, Martineau Lane, Norwich NR1 2DH

The deadline for receipt of responses to this consultation is 23:59hrs on 17 March 2019.





DRAWING TITLE

Great Yarmouth Third River Crossing Further Consultation Design Changes Area 6: Removal of Large Vessel Waiting Facility

Tom McCabe		REV.	DESCRIPTION	DRAWN	CHECKED	DATE	(INITIAL	DATE	DRAWING No.
Executive Director of Community and Environmental Services							SURVEYED BY	OS	02/19	PKA018-MP-103 PROJECT TITLE
Norfolk County Council							DESIGNED BY	KP	02/19	Great Yarmouth
County Hall Martineau Lane							DRAWN BY	KP	02/19	Third River Crossing
Norwich NR1 2SG)						CHECKED BY	GB	02/19	NTS PKA018

Great Yarmouth Third River Crossing Further Consultation on Scheme Proposals at the Community Roots at Mind Site Briefing Note to Accompany Drawing No's PKA018-MP-106 and PKA018-MP-107

1.0 <u>What are the proposed changes?</u>

This note provides an explanation of the proposed changes to the Community Roots at Mind site in order to reduce the impact of the Third River Crossing project (the Scheme) proposals previously presented by the consultation carried out between August and December 2018. This note should be read in conjunction with the attached Drawing No's PKA018-MP-106 and PKA018-MP-107.

2.0 Drawing No PKA018-MP-106

This drawing shows an aerial photograph of the Community Roots at Mind site. Key features within the site are shown, together with the current existing site boundary and the boundary resulting from the Scheme as previously presented by the 2018 consultation.

The hatched area shows an updated Scheme boundary that the Council is now consulting upon. This reduces the impact of the Scheme proposals on the Community Roots at Mind site and provides for a greater area for the main site to be retained compared to that previously proposed. The increased site area would be achieved by:

- Removing the originally proposed drainage ditch on the south side of the site, together with changing the terraced embankment slope between William Adams Way and the Community Roots at Mind site. A typical cross section showing this terrace slope is provided on the drawing (see Cross Section X-X). The slope could be planted as part of the Scheme proposals and, subject to agreement, could be maintained by Community Roots.
- Changing the position of the vehicle turning head at the end of Queen Anne's Road (see Drawing No PKA018-MP-107), which enables the extension of the main Community Roots at Mind site further to the west.

3.0 Drawing No PKA018-MP-107

This drawing shows changes to the public realm and other proposals, which would provide additional areas to accommodate some of the features that are currently on the Community Roots at Mind site. This drawing also shows the same revised main site boundary that is shown in more detail on Drawing No PKA018-MP-106. The proposed changes are as follows (the location of each numbered proposal is shown by a corresponding number on the drawing):

- (1) To change the location of the vehicle turning head at the end of Queen Anne's Road, to provide a greater area for the main Community Roots at Mind site. However, this proposal does reduce the area provided for the relocated allotment site currently located on the north side of Queen Anne's Road.
- (2) To mitigate the reduction in size of the relocated allotment site (noted in (1) above), an extra area of land is proposed to be provided.

- (3) To use an area of public open space for the relocation of the labyrinth that currently occupies an area of the Community Roots at Mind site. If the labyrinth cannot be safely relocated then an option could be to recommission the original artist to recreate the labyrinth at this new location. In order to provide the labyrinth on a level surface a retaining feature will be needed on the southern side of this area (see Cross Section Z-Z on the drawing).
- (4) To relocate the proposed footway closer to the roundabout to provide a separate area for the orchard and individual planting areas that are currently on the Community Roots at Mind site.
- (5) To provide a retaining feature on the western side of the roundabout. This is because the separate area for the orchard and individual planting areas will be at the same level as the main Community Roots at Mind site, but the roundabout is approximately 2m higher. A typical cross section through this area is provided (see Cross Section Y-Y on the drawing).

Community Roots at Mind Site	Approximate Area
Current area of site (Light blue line on Drawing No PKA018-MP-106)	4450m ²
Remaining area of site following construction of the Scheme, as consulted upon in 2018 (Green dashed line on Drawing No PKA018-MP-106)	1800m ²
Area of public space used to accommodate the relocated labyrinth	250m ²
Revised area of site following construction of the Scheme, now being consulted upon:	
Revised main site operational area (3200m ²) (Yellow hatched areas on Drawing No PKA018-MP-106 and 107	Total 3950m²
Additional orchard/planting area east of new roundabout (450m²) (Yellow hatched area on Drawing No PKA018-MP-107)	
Additional area of terraced slope (300m ²) (Area indicated by yellow arrows on Drawing No PKA018-MP-106)	

4.0 <u>Effects of the changes</u>

The table below provides an estimate of the effects of the proposed changes:

5.0 <u>Revised red line boundary</u>

When the Council applies for a Development Consent Order for the Scheme it will seek authorisation for it to be constructed within an area of land shown by a red line on the plans accompanying the application. This is the "red line boundary" (also known as "Order limits"), and it will include:

- All the land the Council seeks to acquire permanently for the Scheme;
- Land over which the Council seeks to create and acquire new rights;
- Land over which the Council seeks powers of temporary possession.

Drawing Nos. PKA018-MP-106 and 107 detail the proposed revised red line boundary. Please note that whilst the drawings show some areas being removed from the red line boundary proposed by the 2018 consultation, the Community Roots at Mind site is not shown as being removed and is shown as still being located within red line boundary. This is because:

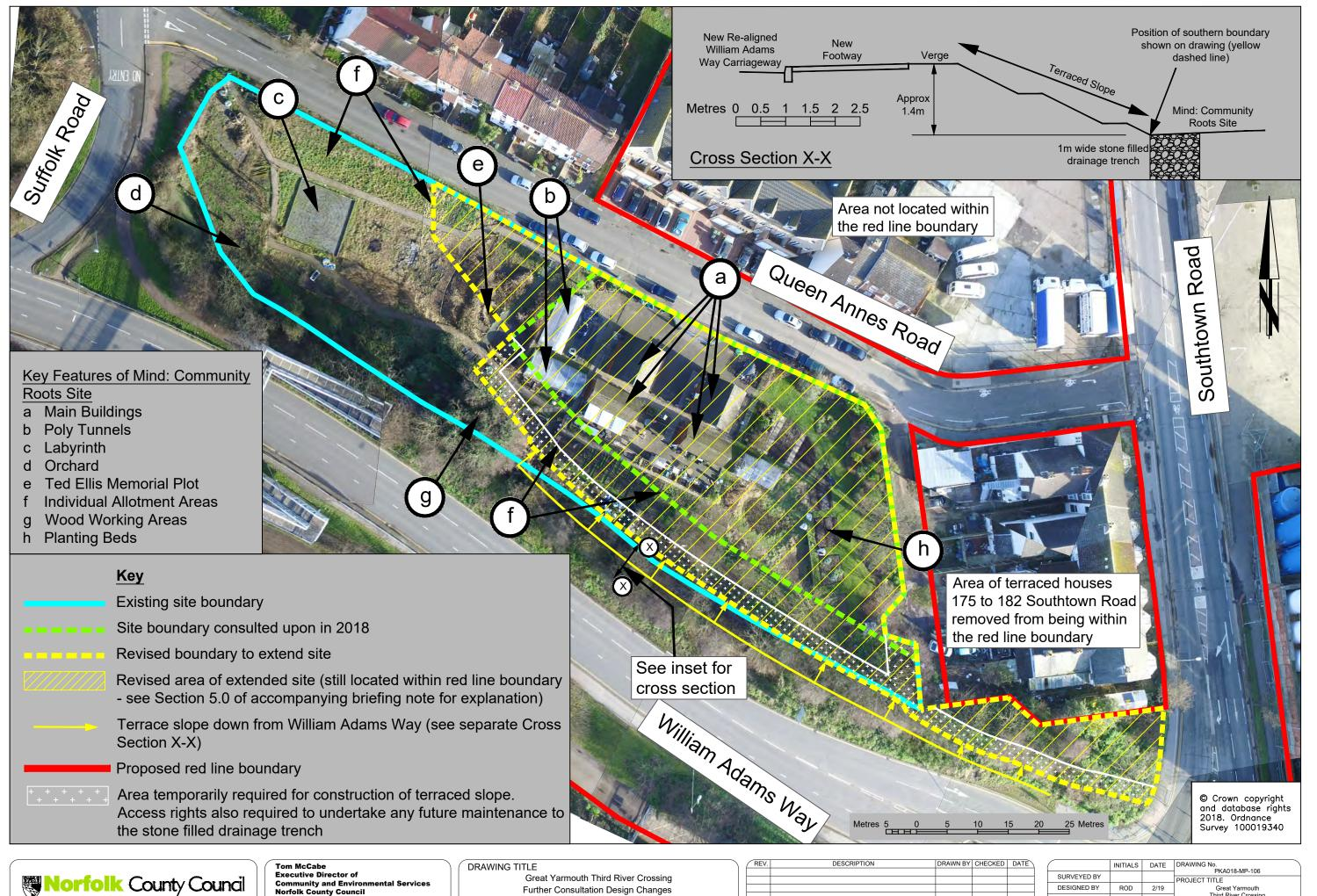
- The Council will need to take temporary possession of a 3m strip of land adjacent to the foot of the terraced slope (proposed on the south side of the site) in order to construct this terraced slope. It will also need to create and acquire new rights to enable future access to this area in order to undertake any inspection and maintenance works that may be required in respect of the proposed stone-filled drainage trench;
- During construction of the Scheme the Council may need to temporarily take possession of parts of the site to undertake work to relocate, protect or replace individual features. At this time the detail of the work which may be required has not been determined and would need to be discussed with the current tenants.

6.0 <u>How to respond to this further consultation</u>

The Council welcomes your views on the proposed changes detailed in this letter and any other matters you may wish to raise. Responses to this consultation should be made by:

- **Emailing:** gy3rc-st3consultation@norfolk.gov.uk
- Writing to: Freepost Plus RTCL-XSTT-JZSK, Norfolk County Council, GY3RC, Ground floor south wing, County Hall, Martineau Lane, Norwich NR1 2DH

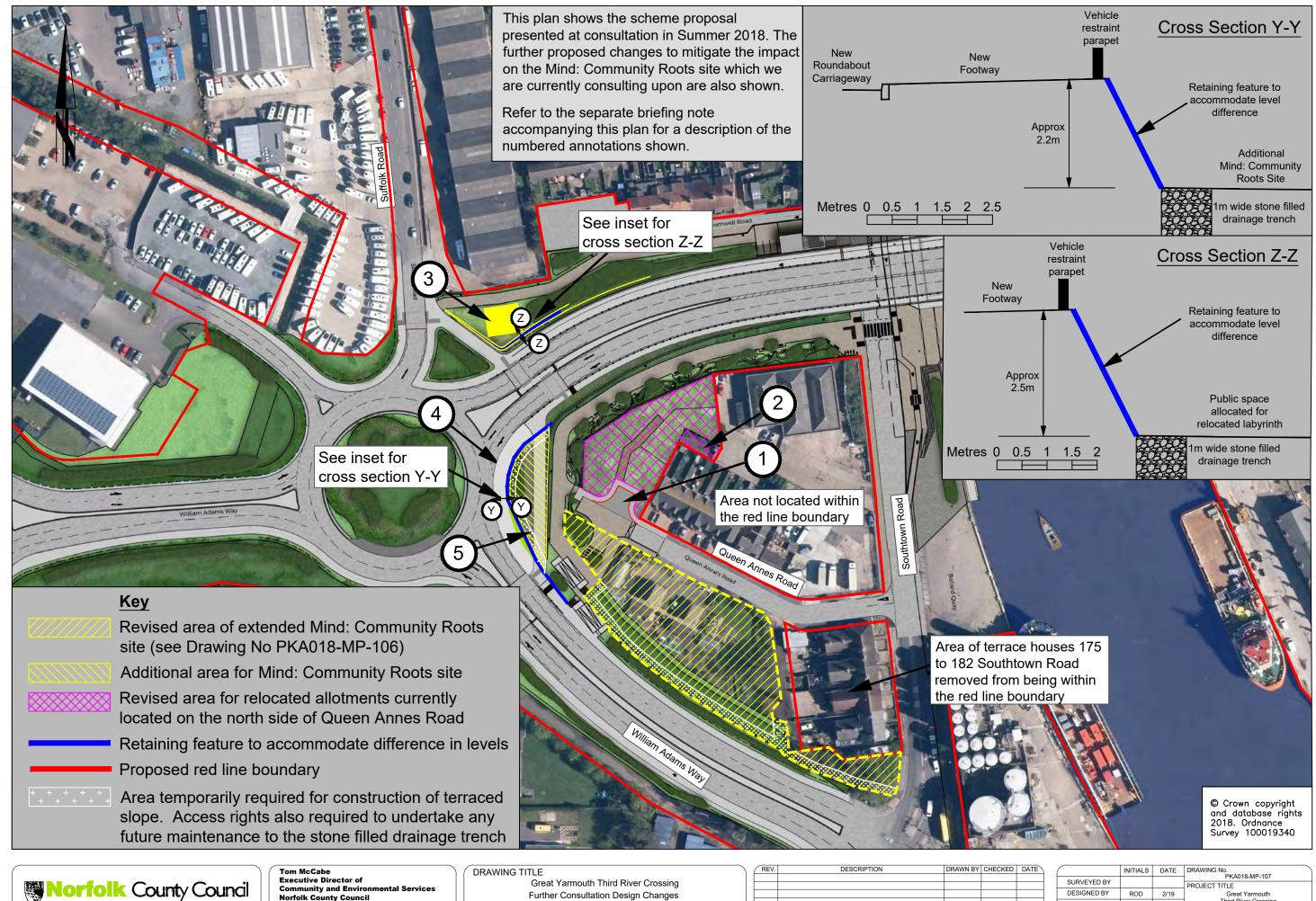
The deadline for responses to this consultation is 23:59hrs on Sunday 24 March 2019



Norfolk County Council County Hall, Martineau Land Norwich NR1 2SG Further Consultation Design Changes

MIND Overhead Drawing

	INITIALS	DATE	DRAWING No.	18 MP 106				
SURVEYED BY			PROJECT TITLE	10-101 - 100				
DESIGNED BY	ROD	2/19						
DRAWN BY	GB	2/19		- 5				
CHECKED BY	GB	2/19	NTS	PILE NO. PKA018				
	DESIGNED BY DRAWN BY	SURVEYED BY DESIGNED BY ROD DRAWN BY GB	SURVEYED BY ROD 2/19 DESIGNED BY ROD 2/19 DRAWN BY GB 2/19	SURVEYED BY DATE PROJECT TITLE DESIGNED BY ROD 2/19 Great DRAWN BY GB 2/19 Third Ri	NIME DATE PKA018-MP-106 SURVEYED BY PROJECT TITLE PROJECT TITLE DESIGNED BY ROD 2/19 Great Yarmouth DRAWN BY GB 2/19 SCALE File No.			



MIND Public Realm Drawing

Norfolk County Council County Hall, Martineau Land

Norwich NR1 2SG

	(INITIALS	DATE	DRAWING No.	40 MD 407)			
	SURVEYED BY			PKA018-MP-107					
	30RVETED BT			PROJECT TITLE					
	DESIGNED BY	ROD	Yarmouth						
	DRAWN BY	GB	2/19	Third Ri	ver Crossing				
		00	2/10	SCALE	FILE No.				
\supset	CHECKED BY	GB	2/19	NTS	PKA018				